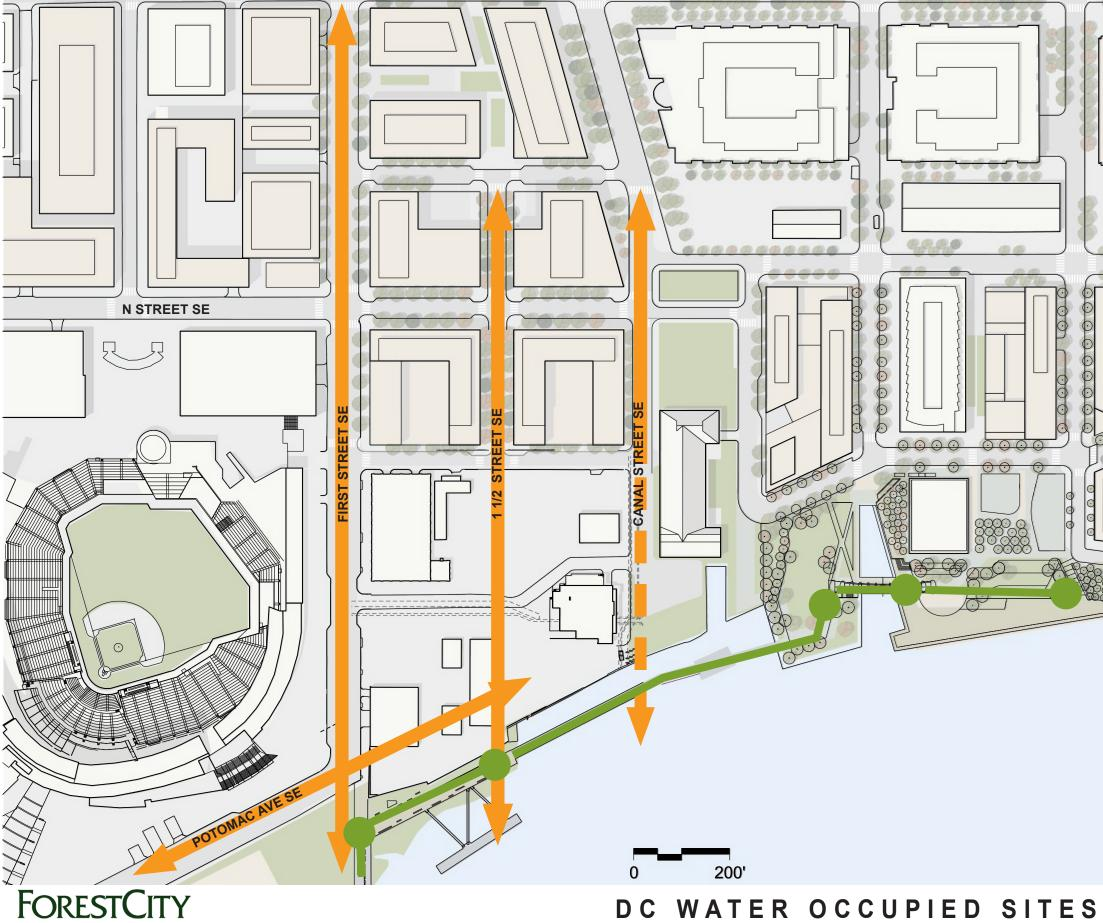
- REPOSITION A LOW-DENSITY, HARD PAVED AND INACCESSIBLE INDUSTRIAL SITE INTO A HIGH-DENSITY, MIXED-USE DEVELOPMENT AND NEW PARK THAT ARE PUBLICLY ACCESSIBLE
- RECONNECT A LONG-SEPARATED PART OF THE DISTRICT BY RETHREADING THE STREET GRID THROUGH THE SITE AND ENHANCING CONNECTIONS TO THE WATERFRONT
- REINFORCE THE ANACOSTIA RIVERWALK TRAIL BY CREATING AN EXPANDED DIAMOND TEAGUE PARK
- **PROMOTE** SUSTAINABILITY THROUGH THE DESIGN OF THE BUILDINGS AND PUBLIC SPACES, AND REDUCE STORM WATER RUNOFF AND HEAT ISLAND EFFECT FROM EXISTING LEVELS
- PRESERVE A MEMORY OF THE SITE'S INDUSTRIAL PAST AND REINTRODUCE THE HISTORIC STREET GRID
- PROVIDE USES THAT REINFORCE AND ENHANCE THE EMERGING SURROUNDING NEIGHBORHOOD, INCLUDING RETAIL AND MIXED-INCOME HOUSING.
- LEVERAGE THE EXTENSIVE AND EXPANDING TRANSPORTATION NETWORK, INCLUDING METRORAIL, METROBUS, BICYCLE ROUTES AND THE ANACOSTIA RIVERWALK TRAIL

THRU-SITE CONNECTIONS

LEGEND



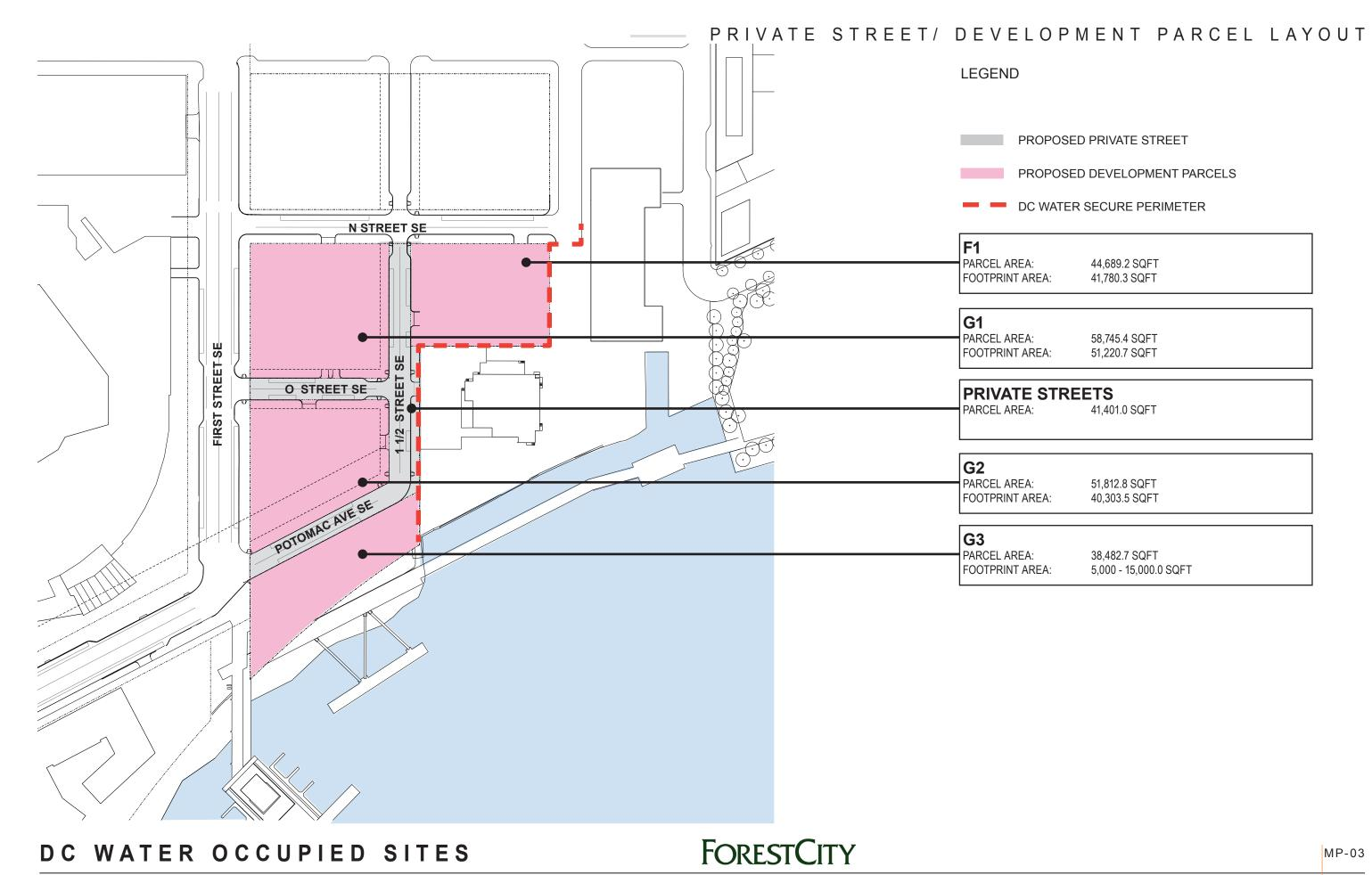


<u>NOTE</u>

THE APPROVED SOUTHEAST FEDERAL CENTER (THE YARDS) MASTER PLAN IS SHOWN FOR ILLUSTRATIVE PURPOSES.

MP-02

DC WATER OCCUPIED SITES



WASHINGTON, DC

AUGUST 29, 2013

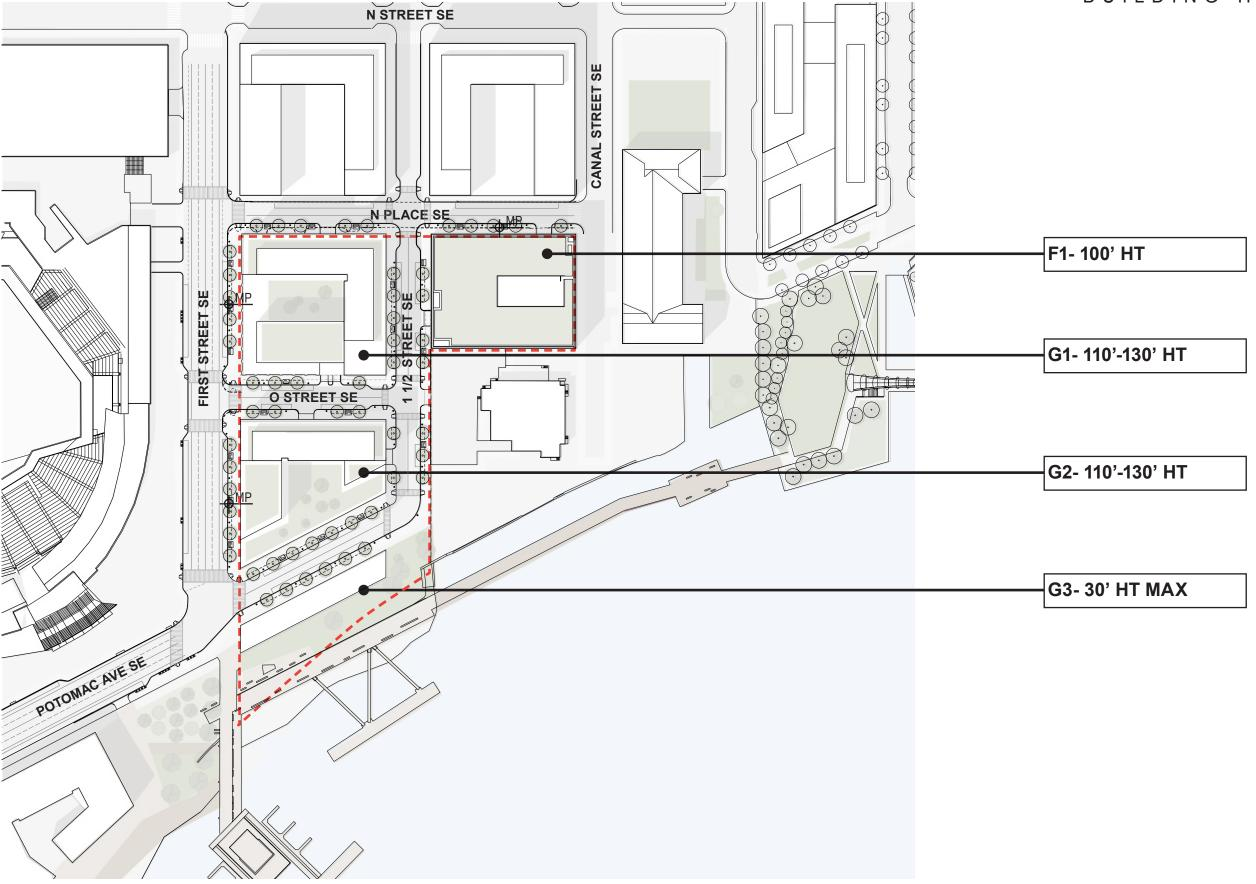
©2013 Shalom Baranes A

shalom baranes associates | architects



FORESTCITY

DC WATER OCCUPIED SITES



DC WATER OCCUPIED SITES

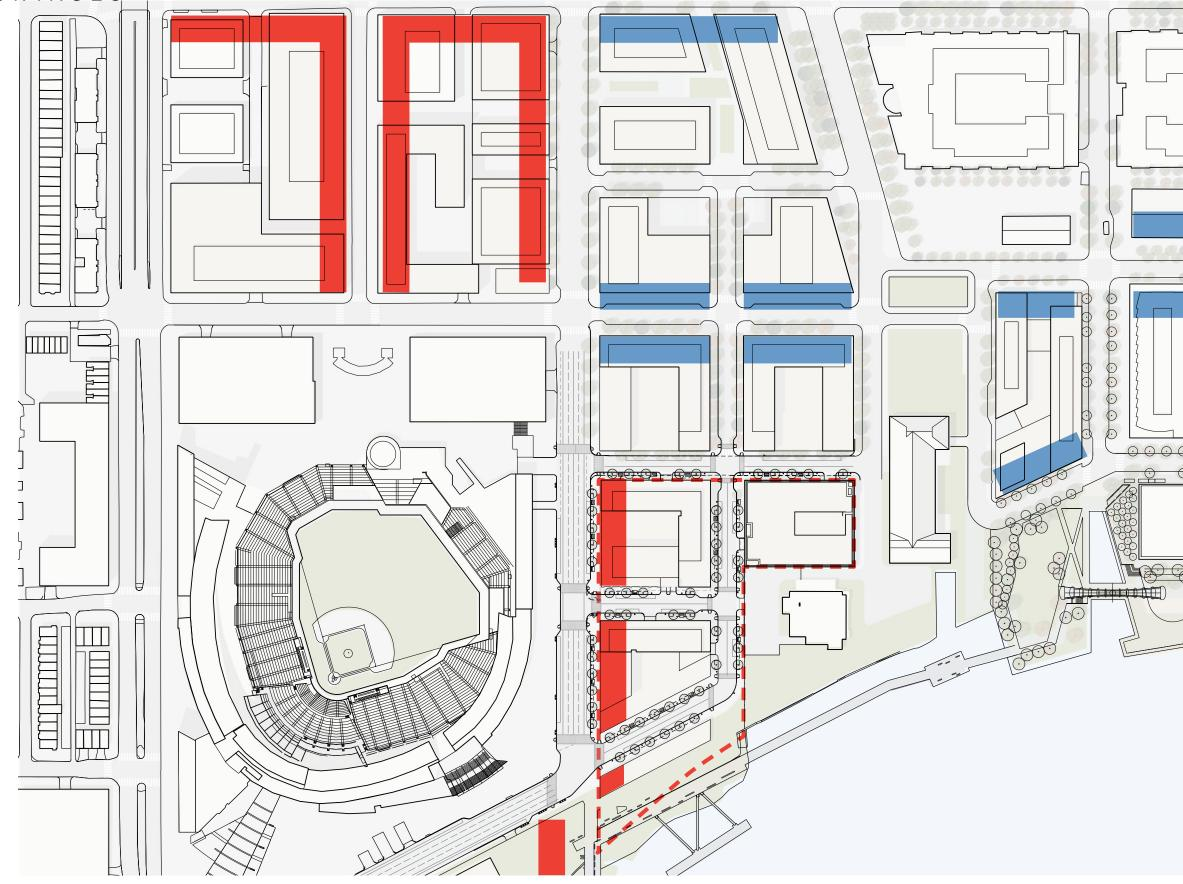
FORESTCITY

MP-05

PREFERRED USE FRONTAGES

LEGEND

CG PREFERRED USE FRONTAGE
SEFC PREFERRED USE FRONTAGE



<u>NOTE</u>

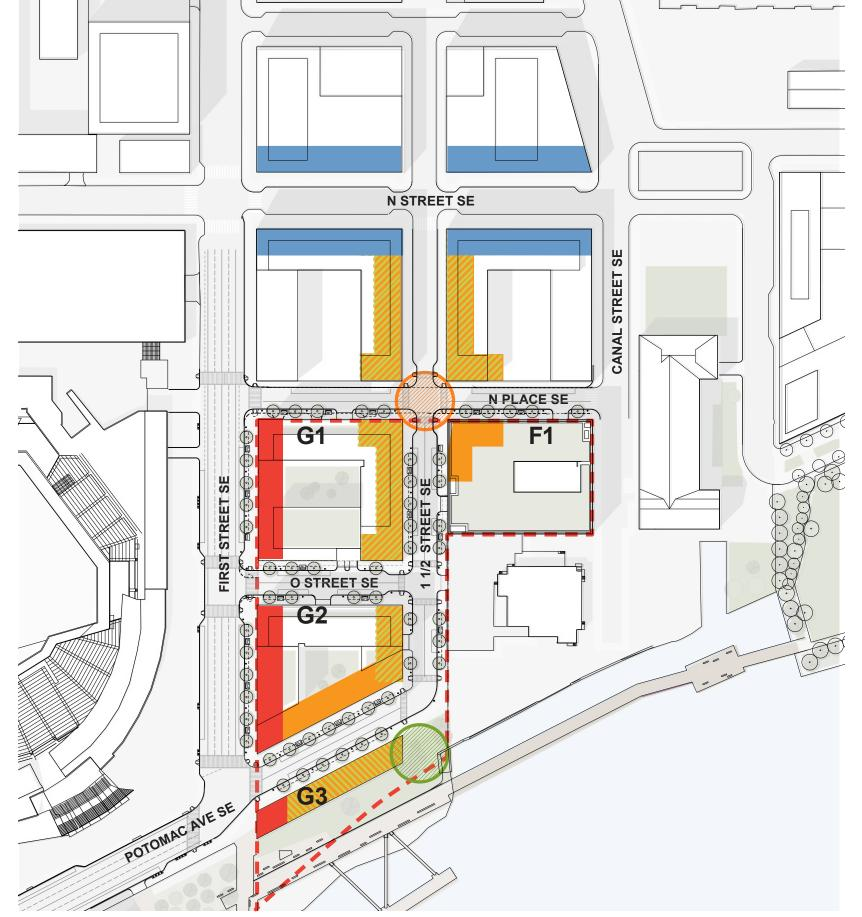
THE APPROVED SOUTHEAST FEDERAL CENTER (THE YARDS) MASTER PLAN IS SHOWN FOR ILLUSTRATIVE PURPOSES.

THE CG AND SEFC OVERLAYS EACH REQUIRE THAT CERTAIN "PREFERRED USES" SUCH AS RETAIL, SERVICE, ENTERTAINMENT AND ARTS USES BE PROVIDED AT THE GROUND FLOOR ALONG CERTAIN STREETS SHOWN.

FORESTCITY

DC WATER OCCUPIED SITES

architects



RETAIL & LOBBY DIAGRAM

LEGEND

CG PREFERRED USE FRONTAGE SEFC PREFERRED USE FRONTAGE PROPOSED RETAIL/ARTS FRONTAGE WITHIN PUD OPTIONAL RETAIL/RESIDENTIAL AMENITY FOCUS WITHIN PUD KEY RETAIL/ARTS FRONTAGE INTERSECTION

OPEN SPACE ANCHOR AREA

NOTES:

THE PREFERRED USE AND RETAIL/ARTS FRONTAGES MAY BE INTERRUPTED BY LOBBIES, FIRE CONTROL ROOMS, STAIR EXITS AND SIMILAR TYPES OF SPACES.

THE CG AND SEFC OVERLAYS EACH REQUIRE THAT CERTAIN "PREFERRED USES" SUCH AS RETAIL, SERVICE, ENTERTAINMENT AND ARTS USES BE PROVIDED AT THE GROUND FLOOR ALONG CERTAIN STREETS SHOWN.

FORESTCITY DC WATER OCCUPIED SITES

MP-07















THESE IMAGES REPRESENT A VARIETY OF STOREFRONT CONDITIONS WHICH TIE THE BUILDING TO THE PUBLIC AREA EXPERIENCE, THROUGH HUMAN SCALE, POROSITY, PROGRAMMATIC FLEXIBILITY (DINING & SHOPS), AND VARYING DIMENSIONS.

MP-08

architects

FORESTCITY


DC WATER OCCUPIED SITES

shalom baranes associates August 29, 2013 WASHINGTON, DC













THESE IMAGES REPRESENT A VARIETY OF ACTIVE SIDEWALKS WITH PUBLIC SEATING AND AMPLE SPACE FOR CAFE AND RESTAURANT SEATING, WHILE SHADED BY TREE CANOPIES AND LINED WITH PLANTINGS.

DC WATER OCCUPIED SITES

FORESTCITY

MP-09